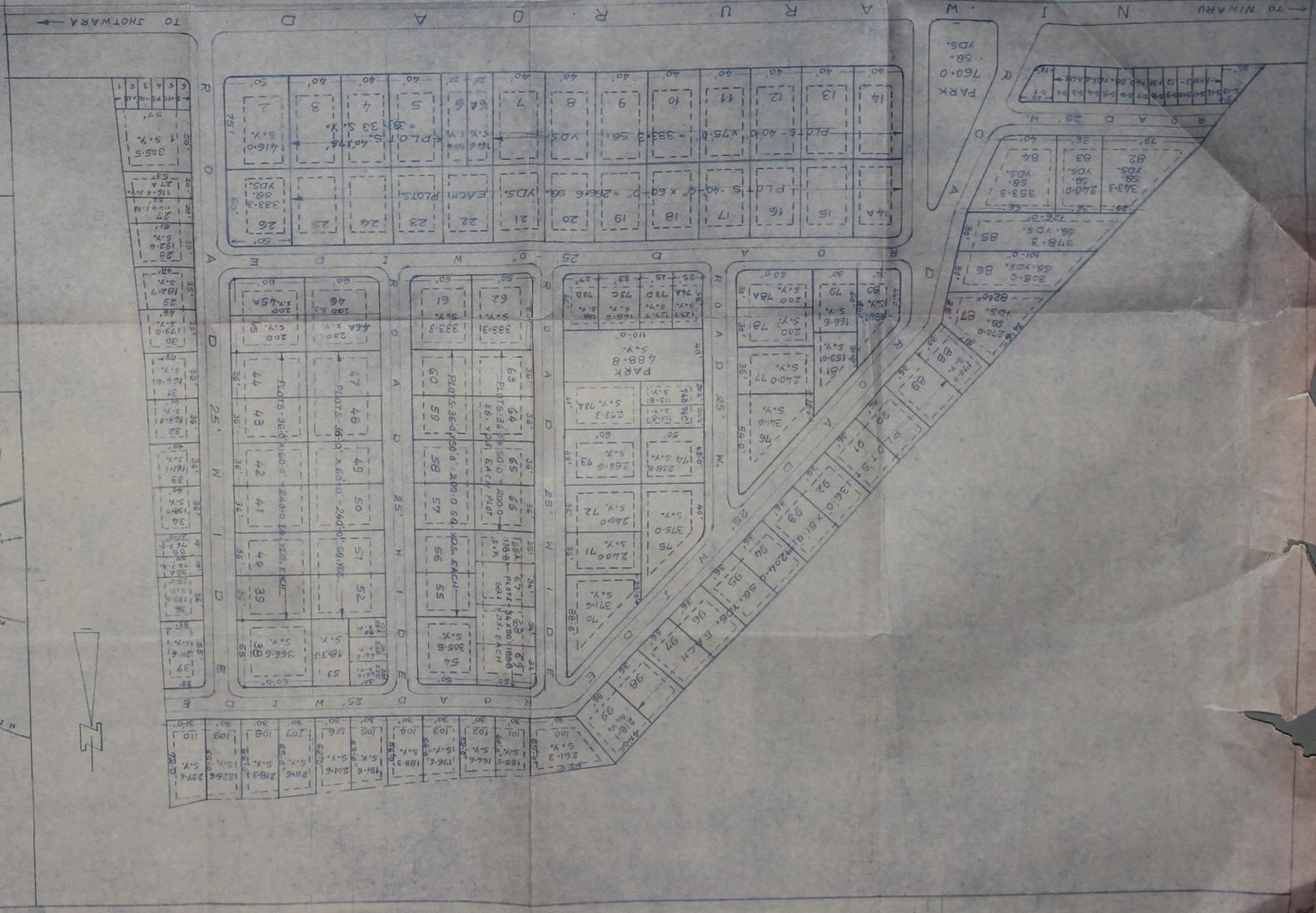


LAYOUT PLAN OF 'SANJAY NAGAR' (SCHEME No. - 7) OF
 OM SHIV GRAH NIRMAN SAHAKARI SAMITI LTD
 ON NIWARU ROAD JHOTWARA - JAIPUR.

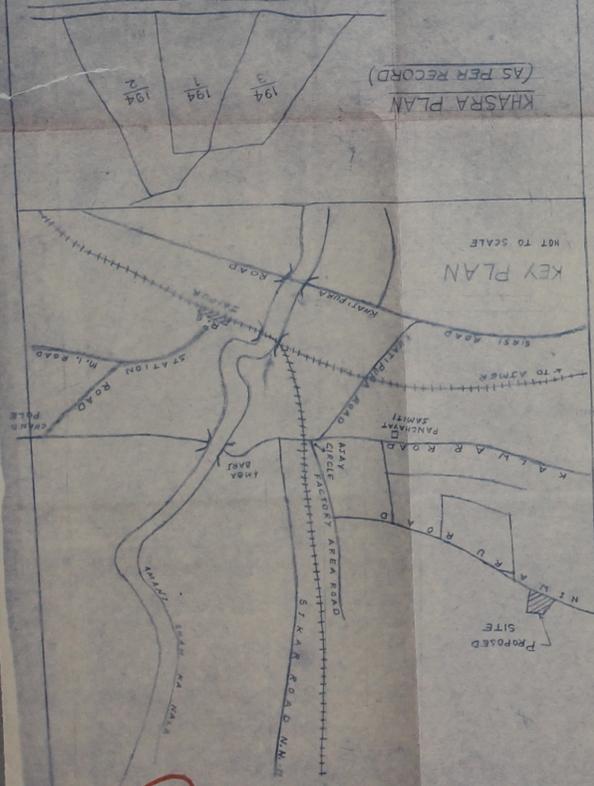
(SCALE - 50 FEET = 1 INCH)

1 AREA OF PLOTS - 29173.6	58. YDS.
2 AREA OF PARKS - 1248.6	58. YDS.
3 AREA OF ROADS - 706.6	58. YDS.
4 AREA OF ROADS - 11321.0	58. YDS.
TOTAL AREA - 42380.0	58. YDS.



- REFERENCE
- 1 FULLY BUILTUP SHOWN THUS
 - 2 PARTIALLY
 - 3 GARAGE
 - 4 BOUNDARY WALL
 - 5 LAYING VACANT
 - 6 ROADS
 - (DIMETRIED)
 - 7 WATER LINE
 - 8 ELECTRIC LINE
 - 9 PUGGY HELL
 - 10 SCHEME BOUNDARY

KHASRA PLAN
 (AS PER RECORD)



25/10/88
 P. S. 101/88
 J. S. 101/88

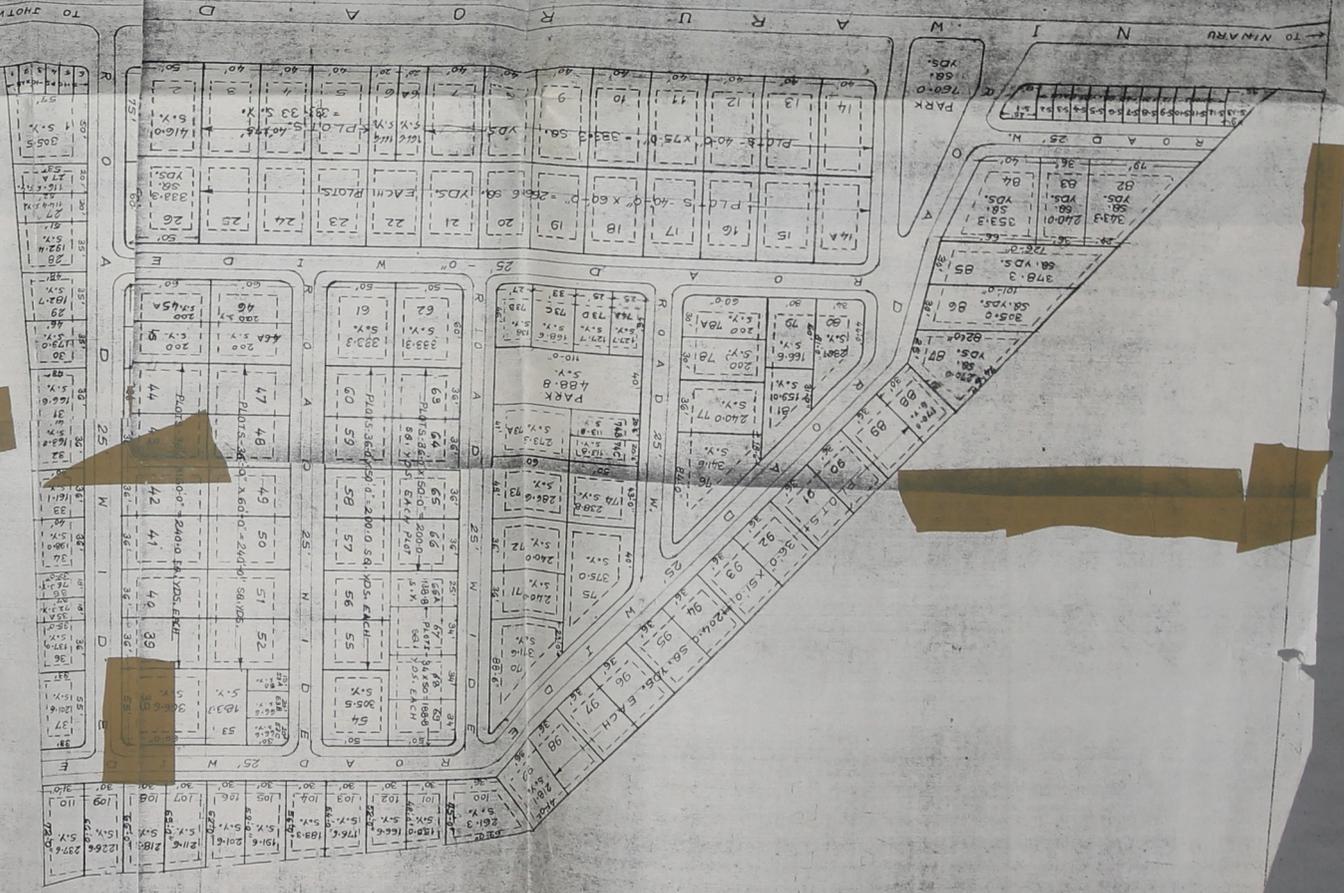
641



(SCALE: 50 FEET = 1 INCH)

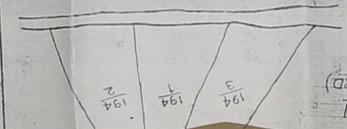
LAYOUT PLAN OF SANJAY NAGAR (SCHEME No. 7) OF OM SHIV GRAH NIRMAN SAHAKARI SAMITI LTD ON NIMARU ROAD JOHWARA - JAIPUR.

TOTAL AREA = 42380 S.S. YDS.
AREA OF ROADS = 1180 S.S. YDS.
AREA OF PARKS = 1800 S.S. YDS.
AREA OF PLAZAS = 280 S.S. YDS.

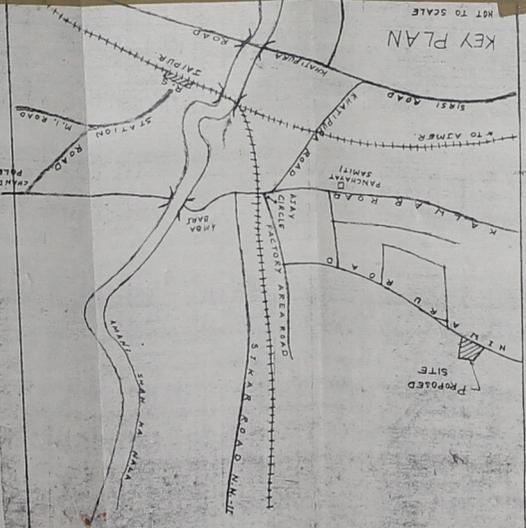


- REFERENCE
- 1 FULLY BUILTUP SHOWN THUS
 - 2 PARTIALLY
 - 3 GARAGE
 - 4 BOUNDARY WALL
 - 5 AVIARY YACHT
 - 6 ROADS
 - 7 METRELED
 - 8 WATER LINE
 - 9 ELECTRIC LINE
 - 10 PUGGY WELL
 - 11 SCHEME BOUNDARY

KHASRA PLAN
(AS PER RECORD)



KEY PLAN



194
100
545

DATE

SCALE

REVISIONS



1	AREA OF PLOTS	58. YDS.
2	AREA OF PARKS	58. YDS.
3	AREA OF ROADS	58. YDS.
4	AREA OF RAILS	58. YDS.
5	TOTAL AREA	42388.58. YDS.

LAYOUT PLAN OF 'SANDAY NAGAR' (SCHEME No. - 7) OF
 OM SHIV GRAH NIRMAN SAHAKARI SAMITI LTD
 ON NIWARU ROAD JHOTWARA - JAIPUR.

(SCALE - 50 FEET = 1 INCH)

TO NIWARU ROAD TO JHOTWARA



- REFERENCE
- 1 FULLY BUILTUP SHOWN THUS
 - 2 PARTIALLY
 - 3 GARAGE
 - 4 BOUNDARY WALL
 - 5 LAYING VACANT
 - 6 ROADS
 - 7 METRLEO
 - 8 CH. H. B. M.
 - 9 WATER LINE
 - 10 ELECTRIC LINE
 - 11 PUGA MELL
 - 12 SCHEME BOUNDARY

KHASRA PLAN (AS PER RECORD)

KEY PLAN

